

DPT Sprint - WRE Long - BRL Middle

Orienteering Weekend Kassel 08.09.-10.09.2023

OSC Kassel e.V. (Event administrator Klaus Müller)

Dear athletes,



We are guests in a special forest, the Habichtswald, for the World and National Ranking Race. Rocky cliffs, stones, and steep passages define the competition area. Not only does the competition area lie within the Habichtswald, but it is also adjacent to the Bergpark Wilhelmshöhe with its iconic landmark, the Herkules, and the water features. The Bergpark has been a UNESCO World Heritage site since 2013. The construction of the unique monuments in the park required a lot of tuff stone, and traces of guarrying can be found in the competition area. Immerse yourselves in this fascinating landscape!

It is not to be taken for granted that we are allowed to run there. Special thanks go to the Wolfhagen Forestry Office and the hunting lessees who supported us positively in obtaining permits. Thanks are also extended to the cities of Kassel and Baunatal, as well as the municipality of Schauenburg-Elgershausen and the Leichenbrüderschaft Elgershausen for their support.

We wish all our guests beautiful competition days, the achievement of your self-set goals, and a pleasant stay.

Organizer & Contacts

Event host Arbeitsgemeinschaft Orientierungssport Deutschland (AGO)

Ausrichter Orientierungslauf- und Ski-Club Kassel e.V.

Event administrator Klaus Müller

TD/ IOF Adviser Gerd Zimmermann (SSV Planeta Radebeul)

Course setter Bojan Blumenstein **DPT Sprint:**

> BRL/WRE Long: Martin Greiner

Hendrik Holzhauer BRL Middle:

Public relations Sabine Rothaug Gernral questions brl@osc-kassel.de

https://www.orientierungslauf-in-hessen.de/orientierungslauf-wochenende-kas Website

sel-2023/

Persons in charge

TD/IOF

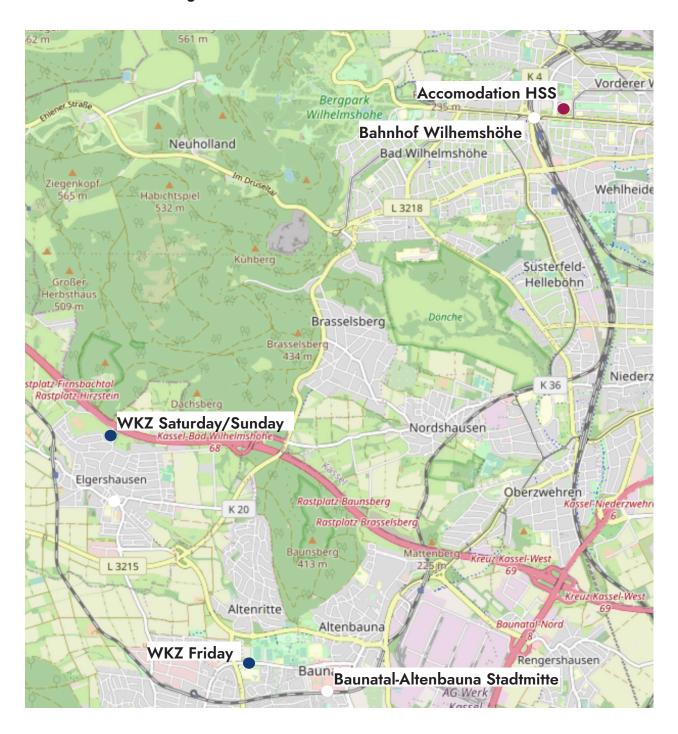
Event administrator Klaus Müller k.u.m.mueller@googlemail.com +49 170 3430286 Technic/ Entrees Markus Müller brl@osc-kassel.de

Public rlations Sabine Rothaug sabine.rothaug@gmx.de **DPT Sprint** Paula Mühlstein paula.muehlstein@t-online.de

greiner@mpe.au.dk WRE/BRL Long Martin Greiner BRL Middle

Hendrik Holzhauer holzhauer.hendrik@gmx.de Hendrik Holzhauer holzhauer.hendrik@amx.de Dormitory Gerd Zimmermann gerd-zimmermann@freenet.de

Location sketch orienteering Weekend Kassel



Kassel region

The North Hessian cultural capital Kassel has a lot to offer with its numerous attractions and is always worth a visit. If you have some free time between the competitions, a visit to the nearby UNESCO World Heritage site, Bergpark Wilhelmshöhe, and other attractions in and around Kassel is always worthwhile. You can find more information about this on our website!





Information Dormitory

Adress Heinrich-Schütz-Schule Kassel

Freiherr-vom-Stein-Str. 11

34119 Kassel

Information Two small field halls with limited capacity are available. Please book them in the O-

Manager. The mass accommodation will open on Friday, September 8, 2023, at

8:00 PM.

Shower facilities are available in the gymnasium

Arrival dormitory Train: Kassel Wilhelmshöhe train station is located 500 meters away from the hall.

Car: For parking, you must use the nearby public parking spaces. There are plenty of paid and free parking options within walking distance. The organizer does not

provide parking spaces.

Arrival Dormitory-Competition Center public transportation

Frriday Option 1 Option 2





Saturday/ Sunday Saturday







more Information: https://www.nvv.de

Information Camping/Caravans

Stellplatz Baunatal: Located directly next to the Competition Center for the DPT Sprint on September

8th is a limited parking area with 14 spaces. There are no toilet or shower

facilities available at this location.

More Information: http://stadtmarketing-baunatal.de/baunatal/wohnmobilstell

platz.php

Campingplatz Kassel: Direct at the Fulda.

Travel time competition center Friday: 20 min


Travel time competition center Saturday/Sunday: 30 min

More Information: https://www.campingplatz-kassel.de/de/home

Genral Info Unfortunately, camping vehicles such as campers, caravans and vans are not all

owed to stay overnight at the Hirzstein festival grounds in Elgershausen. Additional ly, there is no parking available for campers at the mass accommodation site. Please

use the designated parking spaces and campgrounds as described.



Schedule

Friday 08.09.2023 DPT Sprint Baunatal

16:00 - 20:00	ORG-office open in competition center
17:00 - 19:00	Open start time frame for DPT Sprint in Baunatal


20:00 Opening of the dormitory in HSS Kassel 20:30 Closure of the Competition Center

Saturday 09.09.2023 WRE/BRL Long

09:00 - 17:00	ORG-office open: In the competition center at Festplatz Hirzstein, with the last possi ble late registration opportunity for the WRE/BRL Long
10:00 - 13:00	Opportunity to start in the Introductory Orienteering and Children's Orienteering
10:30	Closure dormitory HSS Kassel
11:00	Beginn of the start window WRE/BRL Long
16:00	Flower-Ceremony WRE, price giving until M/H -14
16:30	Opening domitory HSS Kassel
17:00	finish closing time WRE/BRL Long
17:30	Closure competition center

Sunday 10.09.2023 BRL Middle

09:00-14:00	Opening ORG-Büro: In the competition center at Festplatz Hirzstein, with the last possible late registration opportunity for the BRL Middle
09:30	Closure domitory HSS Kassel
10:00 - 13:00	Opportunity to start in the Introductory Orienteering and Children's Orienteering
10:00	Beginn of the start window BRL Middle
13:00	Price giving until M/H -14
14.00	finish closing time BRI Middle





Genral Competition Information

Climate The temperatures in Kassel in September are between a minimum if 10 °C and a

maximum of 19 °C, so the average temperature is 13.9 °C. The average mount of

precipitation is 65 mm.

Punching sytem SPORTident, enter your card number when you register. All versions of SI-Card may

be used, touch free is activated.

SI-Card can be rented for 3€ + 20€ deposit.

Old maps Old maps of the competitions areas are not available.

Entry dates DPT Sprint Baunatal 20.08.2023

WRE/ BRL Long 13.08.2023 BRL Middle 13.08.2023

Entry International W/M 21 starters via IOF Eventor:

https://eventor.orienteering.org/Events/Show/7742

To register for the WRE classes, an IOF-ID is required.

German starters can register via O-Manager:

https://omanager.o-sport.de/service/f?p=105:5::::RP::

International runners in other categories via mail to:

brl@osc-kassel.de

Entry fees DPT Sprint Baunatal up W/H-18 5,00 €

from W/M 21 10,00 €

Late entry fee 3,00 €

open courses 8,00 €

WRE/BRL Long/Middle up W/M-18 8,00 €

from W/M 21 $15,00 \in$ Late entry fee $5,00 \in$

open courses 10,00 €

Competition rules
The events are conducted according to German Orienteering general

competition rules, complemented with rules for German orienteering competitions

and the IOF World Ranking Events.

Sustainability The location of the mass dormitory at Wilhelmshöhe train station is perfectly suitable

for arriving by train. From the mass accommodation, the competition centers can be reached within 40 minutes by bus or tram. So why not consider arriving without a

car?

We would appreciate it if you could bring your own cutlery and dishes for the cate

ring options to help reduce waste.

Cleanlines Please keep the forest, parking areas, and the areas in and around the competition

center and the mass accommodation clean. There are plenty of trash bins available everywhere. When leaving the competition centers, please collect your trash and

dispose of it in one of the ample trash bins provided.

Refundable bottles: please deposit them in the designated bags!

On-site paramedics There will be on-site paramedics from the (DRK) at all competitions.

Data privacy By registering, each participant agrees to the publication of their registration data,

results and any pictures in the start and result lists as well as on the Internet and

other media.

Insurence Participation in the competition is at your own risk. Adequate insurance cover leis

in the the responsibility of the participants. Organizers, hosts, forest owners and

property owners assume no liability.

Direct Courses The direct courses have available start times on all days. You can also register spon-

taneously for them at the organizational office if you wish..

Protest Objections can be submitted to the competition center (opening times see above).

Introducy Orienteering

Entree In Org.-Office SI-Chip Free rental



German Deutschen-Park-Tour sprint in Baunatal 08.09.2022

Karte Erich-Kästner-Schule Baunatal (Stand: 07/2023)

Scale 1:4 000 bis D/H 45-Scale 1:3 000 ab D/H 55-Contour Interval: 2 m

ISSprOM 2019

Map drawing: Familie Blaschke Course Setting: Bojan Blumenstein

Digital print on Pretex

First Start 17:00

Terrain The competition area consists of two different types of terrain: an urban residential

area with a structured road network and small footpaths, and a park area. The terrain

is predominantly flat.

Competition Center Finish, start area, finish drink, cake

Erich-Kästner-Schule Baunatal

Friedrich-Ebert-Allee 33, 34225 Baunatal, Germany

Read out SI-Chips, Toilet

Parkstadion Baunatal South-West Entrance

Arrival Comp. cent. Train: Please get off at the Baunatal-Altenbauna Stadmitte stop. Then walk straight

north to Friedrich Ebert-Alle. Please follow this to the WKZ.

Parking Parkplatz am Parkstadion Baunatal

Am Parkstadion, 34225 Baunatal, Germany https://goo.gl/maps/9sURczVnKxfCSoPy9



Location Sketch Friday

Refreshments We offer coffee/tea (\in 1.00), beverages (\in 1.50 - \in 2.00), and cake (\in 1.00 - \in 1.50).

Toilet The toilets are located in the north-west entrance of the Parkstadion.

Please Note! The use of orienteering shoes with Dobb Spikes is not permitted.

Categories W/M-14, W/M-16, W/M-18, W/M 19-, W/M 35-, W/M 45-, W/M 55-, W/M 65-,

W/M 75-

Open categories: W/M -10, Open SE, Open LE

Start Times The start takes place with free start times between 5:00 p.m. and 7:00 p.m. with a

pre-start of 3 minutes. Therefore, please plan a little more time before the start so t

hat we can give everyone a start time in good time.

Start Time Allocation Before the start, there will be a table where start times will be assigned. You can

choose start times that do not overlap with any other person starting from the same

control point.

Start Setup

- 3 Entering the start lane at your allocated start time with your start time card.		- 1 Take the map
Clear	Control Description	Start station Punch

Start of Orientation 50

50 m after the starting line.

Controldescription

Is located loosely at -2 minutes at the start and on the map. For all age groups, there is a control description with pictograms on the map. In the pre-start area, there are also loose control descriptions in pictogram form for all classes. For the classes D/H -10 and the direct courses, there are also loose control descriptions in text form.

Course

Bahn/ Course	Category						Länge/Length (km)	Postenzahl/Number of Controls	Scale Format	Postenbeschreibung Desrciption
Bahn1	H19, HE	H18	H35				3,5	16	1:4000 A4	Symbole
Bahn2	D19, DE	D18	D35	H16	H45	DirLL	3,3	13	1:4000 A4	Symbole
Bahn3-1	D16	D45					2,8	10	1:4000 A4	Symbole
Bahn3-2	D55	H55	H65				2,8	10	1:3000 A4	Symbole
Bahn4-1	D14	H14					1,9	10	1:4000 A4	Symbole
Bahn4-2	D65	D75	H75				1,9	10	1:3000 A4	Symbole
Bahn5	D10	H10	DirKL				1,6	9	1:4000 A4	Symbole Text

Caution Please pay attention to road traffic! The road traffic regulations (StVO) apply!

Water Water after the finish line in returnable bottles.

Read out The Rad out station is located at the South-West entrance of the Park Stadium.

Results The results will be published on the following website: https://liveresultat.

orientering.se/index.php?lang=en&



Distances Parking - Competition center: 300m

Competition center - Start: 100m

Finish - Read out: 200m

Wine Fest Baunatal 19th Wine Festival from September 8th to September 10th, 2023, at Marktplatz

Baunatal by STAMABA: For the 19th time, the wine festival is attracting the residents of Baunatal and guests from the city to the downtown area. From Friday, September 8th, 2023, to Sunday, September 10th, 2023, there will be 10 vendors offering

wine, beverages, and various food options on-site.

More information: http://www.stadtmarketing-baunatal.de/baunatal/

weinfest-baunatal.php

WRE/ BRL Long Distance in the South Habichtswald 09.09.2023

Map Habichtswald Süd (08/2023)

1:15 000 W/M-18 up W21/M21

1:10 000 W/M-10 up W/M-16 and W/M 35- up W/M 55-

1:7 500 from W/M 60-Contiur interval: 5 m

ISOM 2017

Map drawing: Ingo Horst Course Setter: Martin Greiner

Digital print on Pretex

First Start 11:00

Terrain The competition area is located in the Habichtswald Nature Park, southwest of

Kassel. Large parts of the competition forest are characterized by an old beech fo rest with good runnable terrain. At an elevation of 432 meters above sea level, the

Bismarck Tower stands, from which you can enjoy a magnificent view

over Kassel and its surroundings. The Bismarck Tower is located just a few meters from the Brasselsberg, from which a mountain ridge extends westward through the entire competition area. Around the mountain ridge, the terrain

drops steeply in some places, while on the ridge, there are flatter sections

with various vegetation zones and some greener areas. In addition to old beech forests and steep slopes, participants can expect some rocky terrain and impressive

rock formations.

To the north, the competition area borders the Kassel World Heritage Site, Wil helmshöhe Park. Although it is not part of the competition area, it invites participants to take a stroll after the run to explore the Hercules monument, Wilhelmshöhe Palace, and Löwenburg Castle.

Due to the wet weather in recent months, some parts of the forest may be greener t han expected. However, since there are many open areas in the forest, the forest is generally suitable for running. Competition Center Festplatz Hirzstein Elgershausen

Hirtenstraße 45, 34270 Schauenburg,

Germany

https://goo.gl/maps/BBY85|RGcXjs1y4a6

Arrival Comp. Cent. Bus: See Arrival WKZ Saturday/Sunday

Public Transportation: The competition center can be reached from the Schauenburg-Elgers hausen Raiffeisen bus stop in approximately

15 minutes (1 km)

Car: Please approach the Hirzstein Festplatz

from Elgershausen via Hirtenstraße, as there

will be a one-way street regulation for parking

on Hirtenstraße at the Festplatz grounds.

Parking Parking fees: €2 one-time fee for both days.

Parking areas are located at the Hirzstein Fest

and "Unterm Hirzstein" street.

Please follow the instructions of the parking attendants!

Refreshments Beverages: Coffee/ tea (1,00€), water, appplejuice und iso (1,50€), alk.

free beer/radler (2,00€)

Food: Cake & waffels (1,00 -1,50€), Goulash- and vegetarian Soup (3-5€)

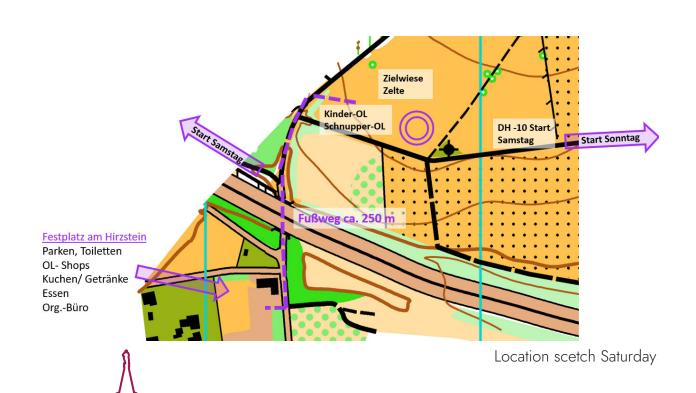
Note!: We would appreciate it if you bring your own cutlery, plates, and cups!

The restrooms are located in the building at the Hirzstein Festplatz. Please

do not enter this building with orienteering shoes (OL shoes).

platz and along the roadside of Hirtenstraße

Toilet



10

Distances Parking, Competition Center - Finish: 250 - 1000 m

Finish - Start 1: 1.8 km, 120 hm

Finish- Start D/H -10: 300 m

O-Shops On Saturday, the orienteering shop Conrad and Sportvogl will be selling orienteer-

ing supplies at the Hirzstein Festplatz.

Kids-O On Saturday, there will be a free children's orienteering event on the finish field

from 10:00 AM to 1:00 PM. Younger children should start with adult supervision.

Embargo Check out <u>o-sport.de/wettkaempfe/gelaendesperren</u> (08.09.-10.09.2023)

Categories W/M-10, W/M-12, W/M-14, W/M-16, W/M-18, W/M 21, W/M 19 AL, W/M 19

AK, W/M 35-, W/M 40-, W/M 45-, W/M 50-, W/M 55-, W/M 60-, W/M 65-,

W/M 70-, W/M 80-, W/M 85-

Open categories: Open MD/SD, Open ME/SE

WRE The M/W 21 classes in the Federal Ranking Long Distance event on Saturday will

be conducted as a World Ranking Event (WRE). The expected winning times in the W21 category are between 70-80 minutes, and in the M21 category, they are between 90-100 minutes. The start lists for these classes will be built based on WRE

points.

Starting number WRE Will be provided for the elite classes on Saturday. They can be picked up at the

event office on Saturday. The starting numbers must be worn visibly on the upper

body.

Warm-Up Map It can be picked up at the organization office. The start of the warm-up course is on

the way to the start and is marked on the terrain.

Way to Start 1 Please allocate enough time to get to the start and follow the marked route.

Regulation M/W -10 In the M/W -10 class, the following procedure for the competition should be noted:

Children starting in this class will have the opportunity to discuss their orienteering

map with a supervising person in the starting area.

Start 2 M/W -10 The M/W -10 classes have a separate start! It is located 300 meters west of the

finish field. The pre-start for M/W -10 is 6 minutes.

Start setup (Start 1)

- 3 Entering the start- ing lane	- 2 Check	- 1 Map Pick-Up
Clear		

Start orientation

45 m behind the map pick-up.

Controldescription

The instructions before the pre-start are to be taken from the starting area itself and are printed on the map. For all age groups, there is a control description with pictograms on the map. Additionally, in the starting area, there are loose control descriptions in pictogram form for all classes. For the M/W -10 classes and the direct courses, there are also loose control descriptions in text form.

Refreshment control In the terrain, there are four refreshment stations stocked with water, and they are appropriately marked on the map.

Courses BRL/WRE Long

Bahn/Course			Categ	jory			Länge/Length (km)	Höhenmeter/ Elevation (m)	Postenzahl/ Number of Controls	Scale Format	Postenbeschreibung/ Description
Bahn1	H19, HE						15,1	565	25	1:15000 A3	Symbole
Bahn2	H20	H21AL					11,00	420	20	1:15000 A3	Symbole
Bahn3-1	D19, DE						9,6	345	19	1:15000 A3	Symbole
Bahn3-2	H35						9,6	345	19	1:10000 A3	Symbole
Bahn4-1	H18						8,4	265	15	1:15000 A3	Symbole
Bahn4-2	H40						8,4	265	15	1:10000 A3	Symbole
Bahn5	H45						8,0	215	15	1:10000 A3	Symbole
Bahn6-1	H21AK						7,1	160	13	1:15000 A3	Symbole
Bahn6-2	H50						7,1	160	13	1:10000 A3	Symbole
Bahn7	H55						6,2	215	15	1:10000 A3	Symbole
Bahn8-1	D18	D19AL					6,3	170	12	1:15000 A3	Symbole
Bahn8-2	D35	H16					6,3	170	12	1:10000 A3	Symbole
Bahn9-1	D40						5,6	160	12	1:10000 A3	Symbole
Bahn9-2	H60						5,6	160	12	1:7500 A3	Symbole
Bahn10-1	D19AK						4,8	165	12	1:15000 A3	Symbole
Bahn10-2	D16	D45					4,8	165	12	1:10000 A3	Symbole
Bahn10-3	H65						4,8	165	12	1:7500 A3	Symbole
Bahn11-1	D50	D55					3,8	90	10	1:10000 A3	Symbole
Bahn11-2	H70						3,8	90	10	1:7500 A3	Symbole
Bahn12	D60	D65	H75				3,4	85	9	1:7500 A3	Symbole
Bahn13	D70	D75	D80	D85	H80	H85	2,7	35	8	1:7500 A3	Symbole
Bahn14	D14	H14					3,7	95	13	1:10000 A3	Symbole Text
Bahn15	D12	H12					2,9	65	10	1:10000 A3	Symbole Text
Bahn16	D10	H10					1,8	55	8	1:10000 A3	Symbole Text
Bahn17	DirMS						5,6	145	12	1:10000 A3	Symbole Text
Bahn18	DirKS						4,7	160	11	1:10000	Symbole Text
Bahn19	DirML						3,7	65	11	1:10000	Symbole Text
Bahn20	DirKL						2,5	20	7	A3 1:10000 A3	Symbole Text





Caution

Rock Wall: In the terrain, there is a rock wall in the final part of the course that can be easily overlooked from above, and it is very steep and dangerous. For this reason, this area is marked as a restricted zone and is marked in the terrain with barrier tape.



Holes: There are two deep rock holes in the terrain, which are marked on the map with the corresponding object.



Map drop-off

The maps will be collected by club after the race on Saturday and distributed again after the BRL event on Sunday.

Warter

Water after the finish line in returnalbe bottles.

SI Read out

The SI Read-out is located at the building on the Festplatz Hirtzstein.

Results

The results will be published on the following website: <a href="https://liveresultat.com/https:

orientering.se/index.php?lang=en&

Price giving

ceremony for the WRE classes W21 and M21, as well as an award ceremony for all age groups up to and including W/M -14. This will probably take place at 4:00 p.m. on the target meadow.

BRL Middle Distance South Habichtswald 10.09.2023

Map Habichtswald Süd (08/2023)

1:10 000 W/M-10 up W/M 55-

1:7 500 from W/M 60-Contour level: 5 m

ISOM 2017

Map drawing: Ingo Horst

Course Setter: Hendrik Holzhauer

Digital print on Pretex

Fist Sart 10:00

Terrain The competition area is located in the Habichtswald Nature Park, southwest of

Kassel. Large parts of the competition forest are characterized by an old beech fo rest with good runnable terrain. At an elevation of 432 meters above sea level, the

Bismarck Tower stands, from which you can enjoy a magnificent view

over Kassel and its surroundings. The Bismarck Tower is located just a few meters from the Brasselsberg, from which a mountain ridge extends westward through the entire competition area. Around the mountain ridge, the terrain drops steeply in some places, while on the ridge, there are flatter sections with various vegetation zones and some greener areas. In addition to old beech

forests and steep slopes, participants can expect some rocky terrain and impressive

rock formations.

To the north, the competition area borders the Kassel World Heritage Site, Wil helmshöhe Park. Although it is not part of the competition area, it invites participants to take a stroll after the run to explore the Hercules monument, Wilhelmshöhe Pala-

ce, and Löwenburg Castle.

Due to the wet weather in recent months, some parts of the forest may be greener than expected. However, since there are many open areas in the forest, the forest is

generally suitable for running.

Competition Center Same as Saturday. See info BRL/WRE Long Arrival Comp. Cent. Same as Saturday. See info BRL/WRE Long Parking Same as Saturday. See info BRL/WRE Long

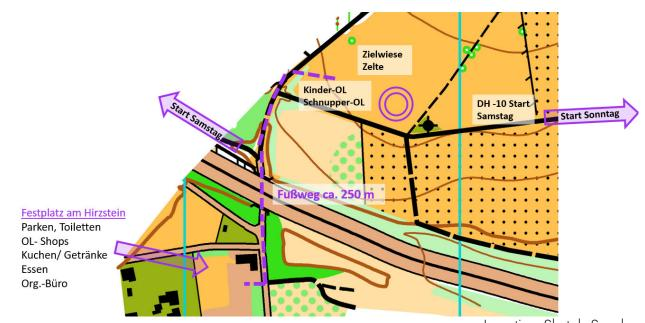
Refreshments Beverages: Coffee/ tea (1,00€), water, appplejuice und iso (1,50€), alk.

free beer/radler (2,00€)

Food: Cake & waffels (1,00 -1,50€), vegetarian Soup and Bratwurst (3-5€)

Note!: We would appreciate it if you bring your own cutlery, plates, and cups!

Toilet Same as Saturday. See info BRL/WRE Long



Location Sketch Sunday

Distances Parking, Competition Center - Finish: 250 - 1000 m

Finish - Start: 650 m

O-Shops On Sunday, the orienteering shop Conrad and Sportvogl will be selling orienteer-

ing supplies at the Hirzstein Festplatz.

Kids-O On Sunday there will be a free children's orienteering event on the finish field

from 10:00 AM to 1:00 PM. Younger children should start with adult supervision.

Kategorien W/M-10, W/M-12, W/M-14, W/M-16, W/M-18, W/M 21, W/M 19 A,W/M 35-,

W/M 40-, W/M 45-, W/M 50-, W/M 55-, W/M 60-, W/M 65-, W/M 70-,

W/M 80-, W/M 85-

Open categories: Open MD/SD, Open ME/SE

Warm-Up Please warm up on the way to the start and on the field before the start! The forest

must not be entered beforehand.

Regulation M/W -10 In the M/W -10 class, the following procedure for the competition should be noted:

Children starting in this class will have the opportunity to discuss their orienteering

map with a supervising person in the starting area.

Start setup

- 3 Entering the start- ing lane	- 2 Check	- 1 Map Pick-Up
Clear		

Start orientation

70 m afte the map pick-up.

Controldescription

The instructions before the pre-start are to be taken from the starting area itself and are printed on the map. For all age groups, there is a control description with pictograms on the map. Additionally, in the starting area, there are loose control descriptions in pictogram form for all classes. For the M/W -10 classes and the direct courses, there are also loose control descriptions in text form.

Courses BRL Middle

Bahn/Course	,	Cate	gory		Länge/Length (km)	löhenmeter/Elevation (m	Postenzahl/ Number of Controls	Scale Format	Postenbeschreibung/ Description
Bahn1	H19, HE				5,5	255	20	1:10000 A4	Symbole
Bahn2	D19, DE	H20	H35	H21A	5,0	205	19	1:10000 A4	Symbole
Bahn3	H18	H40			4,4	150	16	1:10000 A4	Symbole
Bahn4	H45				4,2	145	13	1:10000 A4	Symbole
Bahn5	D19A	H50	H16		3,9	190	14	1:10000 A4	Symbole
Bahn6	D18	D35	H55		3,5	145	15	1:10000 A4	Symbole
Bahn7-1	D16	D40			3,2	130	10	1:10000 A4	Symbole
Bahn7-2	H60				3,2	130	10	1:7500 A4	Symbole
Bahn8-1	D45	D50			2,6	105	10	1:10000 A4	Symbole
Bahn8-2	H65	H70			2,6	105	10	1:7500 A4	Symbole
Bahn9	D14	H14			2,5	90	9	1:10000 A4	Symbole Text
Bahn10-1	D55				2,2	85	9	1:10000 A4	Symbole
Bahn10-2	H75 8				2,2	85	9	1:7500 A4	Symbole
Bahn11	D60	D65			1,9	50	8	1:7500 A4	Symbole
Bahn12	D70	D75	D80	D85	1,7	60	6	1:7500 A4	Symbole
Bahn13	D12	H12			2,4	90	9	1:10000 A4	Symbole Text
Bahn14	D10	H10			2,1	55	8	1:10000 A4	Symbole Text
Bahn15	H80	H85			1,9	55	7	1:7500 A4	Symbole
Bahn16	DirMS				3,2	130	9	1:10000 A4	Symbole Text
Bahn17	DirKS				2,8	100	10	1:10000 A4	Symbole Text
Bahn18	DirML				2,4	110	9	1:10000 A4	Symbole Text
Bahn19	DirKL				2,0	55	8	1:10000 A4	Symbole Text





Caution Please take a look at the instructions in the WRE/BRL Long section.

Map drop-off

The maps will not be collected on Sunday. However, for the sake of fairness, plea-

se discuss them only after all participants have started so that late starters do not have an advantage. The maps from Saturday can be collected after completing the

BRL Middle Distance event.

Water Wasser in Pfandflaschen.

Warter Water after the finish line in returnalbe bottles.

SI read out The SI Read-out is located at the building on the Festplatz Hirtzstein.

Results The results will be published on the following website:: https://liveresultat.

orientering.se/index.php?lang=en&

Price giving On Sunday, there will be an award ceremony for all age groups up to and including

M/W -14. It is scheduled to take place at approximately 13:00 on the finish field.

We are looking forward to a fantastic orienteering weekend in Kassel! euer OSC Kassel e.V.







WRE/ BRL LONG

